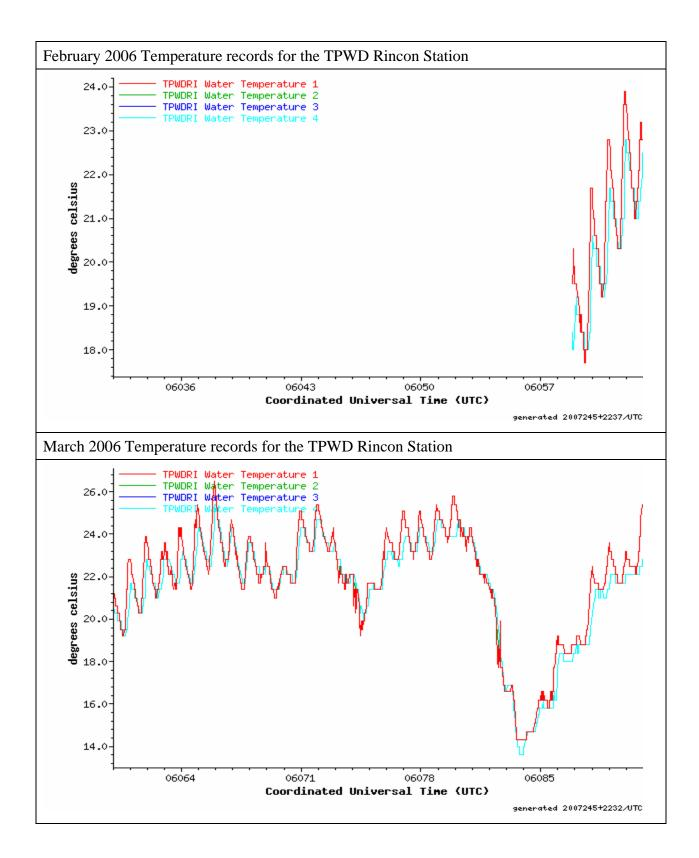
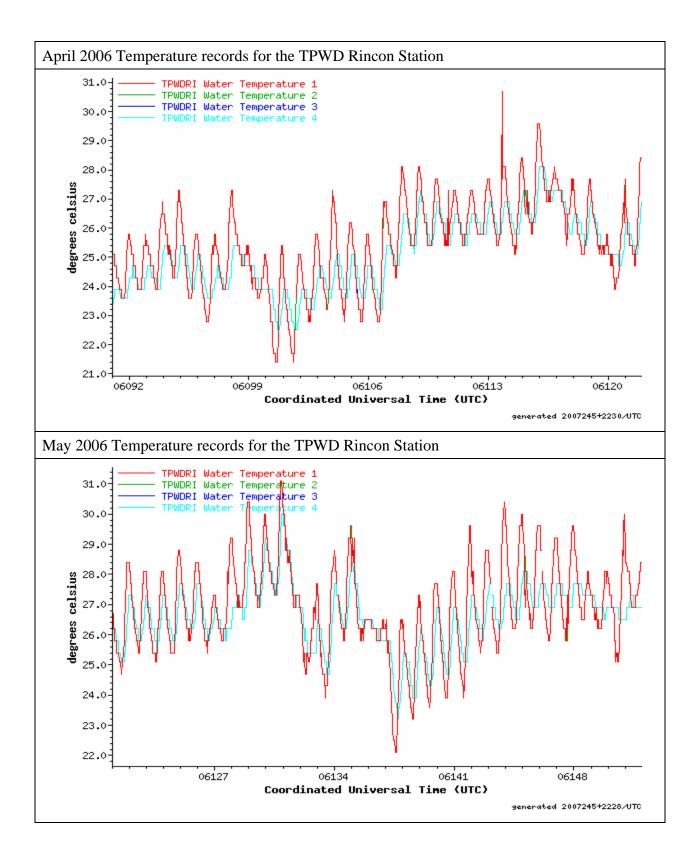
## Appendix I

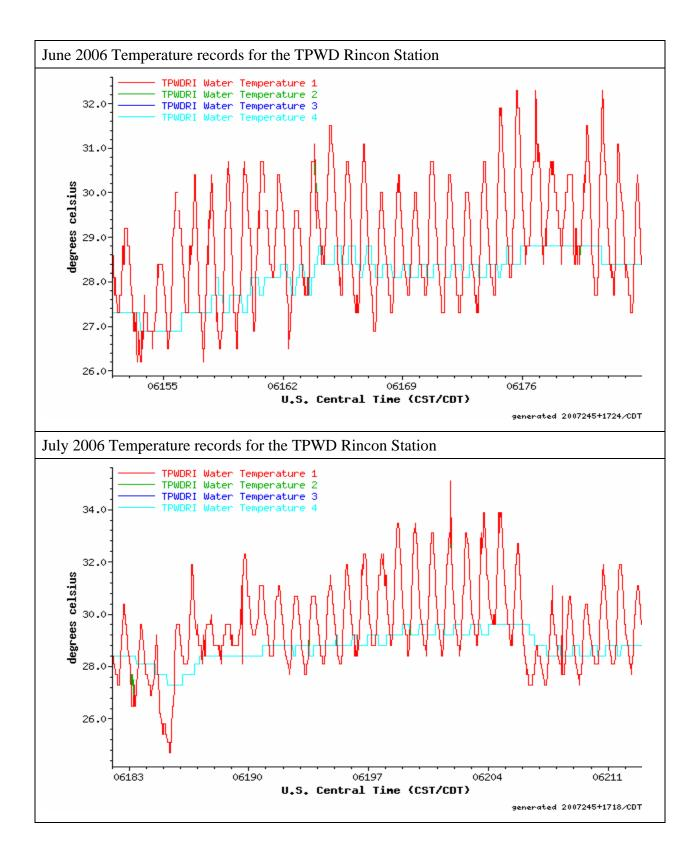
## Water Temperature Histories at TPWD Rincon Station

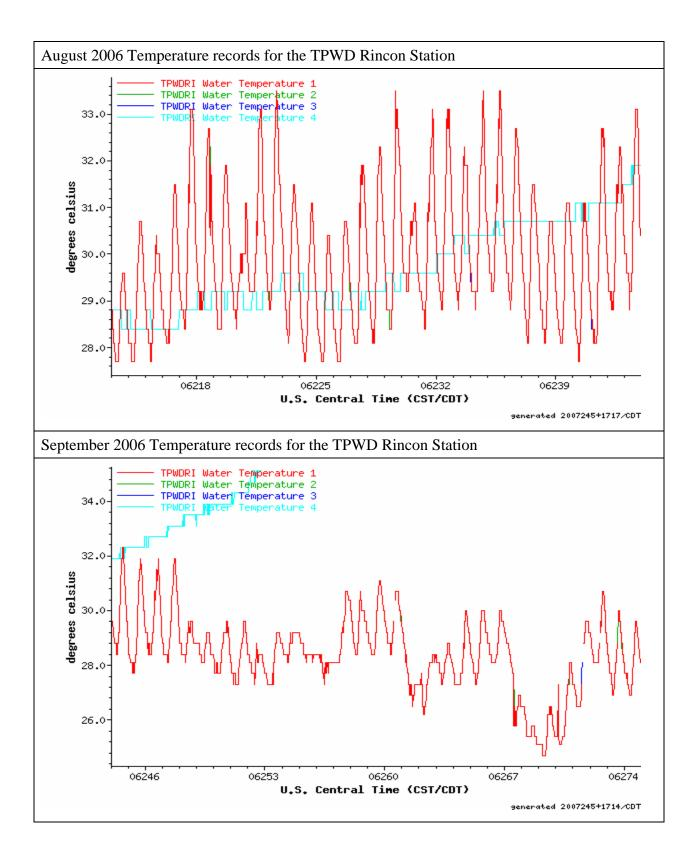
Monthly temperature profiles measured at the Texas Parks and Wildlife Department Rincon station from February 27, 2006, date of the station installation to August 31, 2007. Discussion of the profiles is found in the text of the related report "Monitoring and Predictive Modeling of Water Temperatures in the Laguna Madre". For this report the time series were mostly unprocessed and for this station include a small number of spikes due to transmission problems or other similar technical problems. After analysis (see report text) the spikes were removed from the station records accessible to the general public. They were kept in this report to support the analysis and discussion.

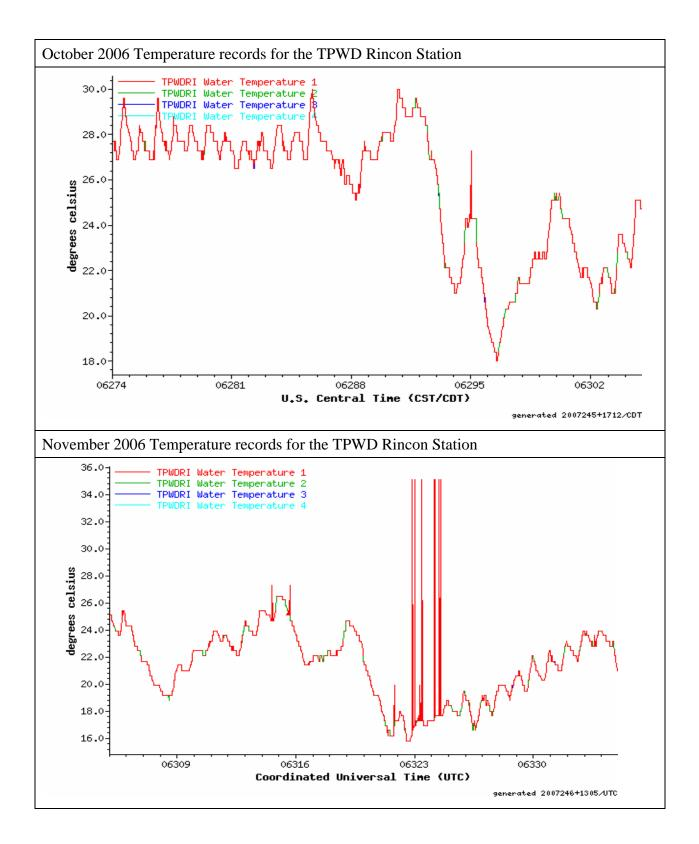
Station Name:	Texas Parks & WIIdlife Department, Rincon Station	
DNR ID:	140	ALL
Abbreviation:	TPWDRI	
	26° 48.090' N, 97° 28.236' W	
	26.8015000 / -97.4706000	
url:	http://lighthouse.tamucc.edu/overview/140	
Information collected:	water temperatures at 4 depth within the water column	
Data collection Start:	February 27, 2006	
	Satellite transmission, measurements available on the web typically within 1 hr.	TT T
	July 24, 2007: Station inspection – No replacement	
Other information:		

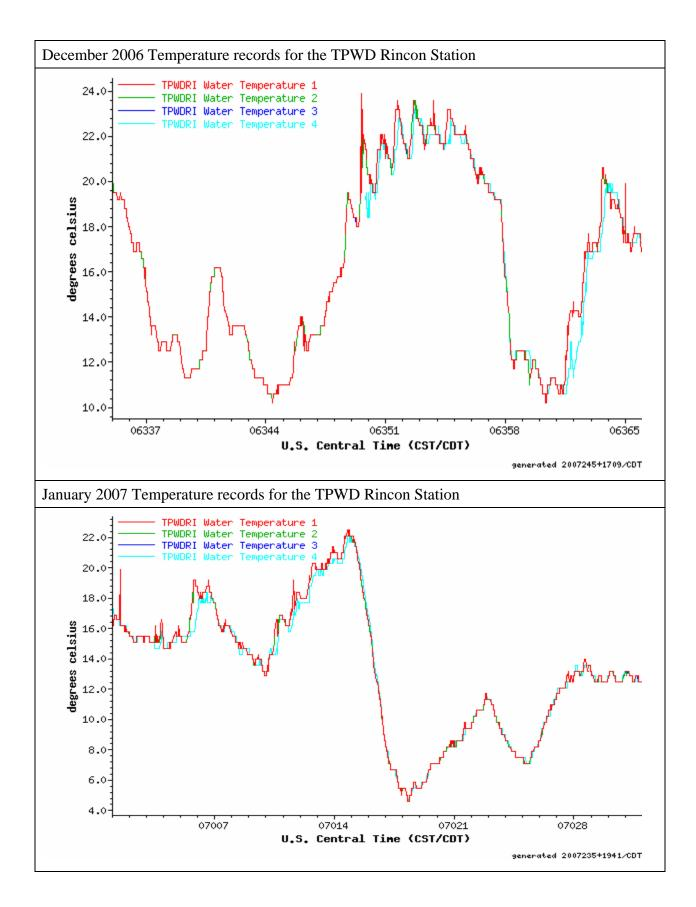












## AI - 7/11

